

## Planning Committee A

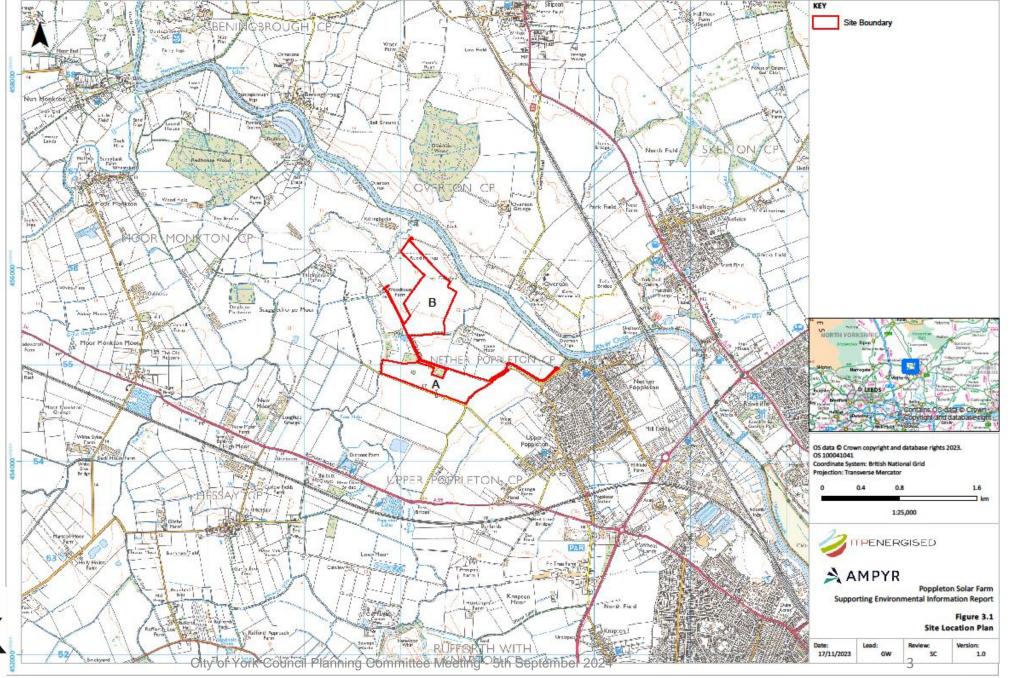
To be held on 5<sup>th</sup> September 2024

# 23/02254/FULM - Land To The South Of New Farm, Lords Lane, Nether Poppleton, York

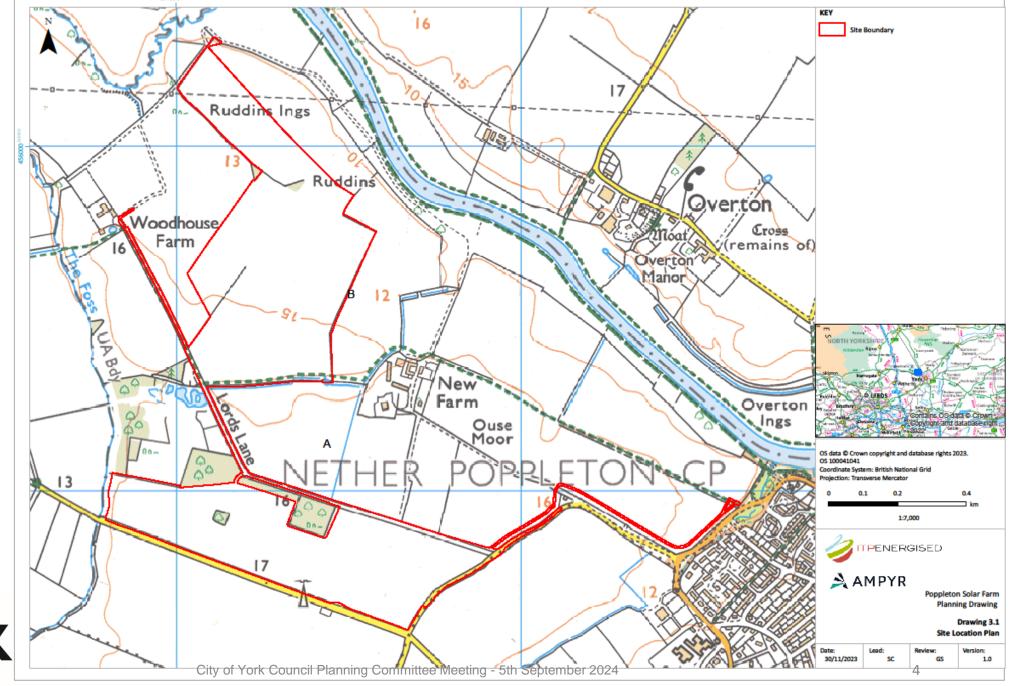
Installation of a solar farm with associated infrastructure, access, security fencing and landscaping



Wide Context Site Location Plan showing Areas A and B



#### Site Location Plan





#### Area A from Southwest





City of York Council Planning Committee Meeting - 5th September 2024

#### Area B from the Northwest





City of York Council Planning Committee Meeting - 5th September 2024

#### Area B from West





City of York Council Planning Committee Meeting - 5th September 2024

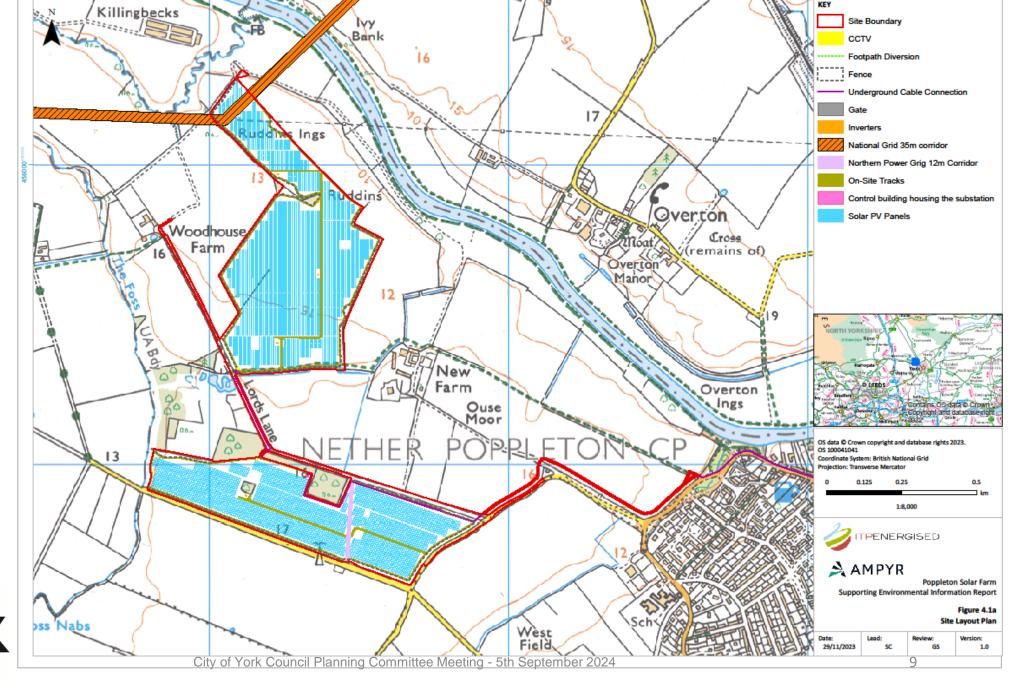
#### Area B Western Boundary





City of York Council Planning Committee Meeting - 5th September 2024

#### Site Layout Plan





#### **Extended Site** Layout showing Grid Connection

LEGEND:

Red line boundary

Proposed gate

Proposed fence

station (MVS)

Proposed solar panels

Proposed control building

Proposed CCTV camera

National Grid 35m corridor

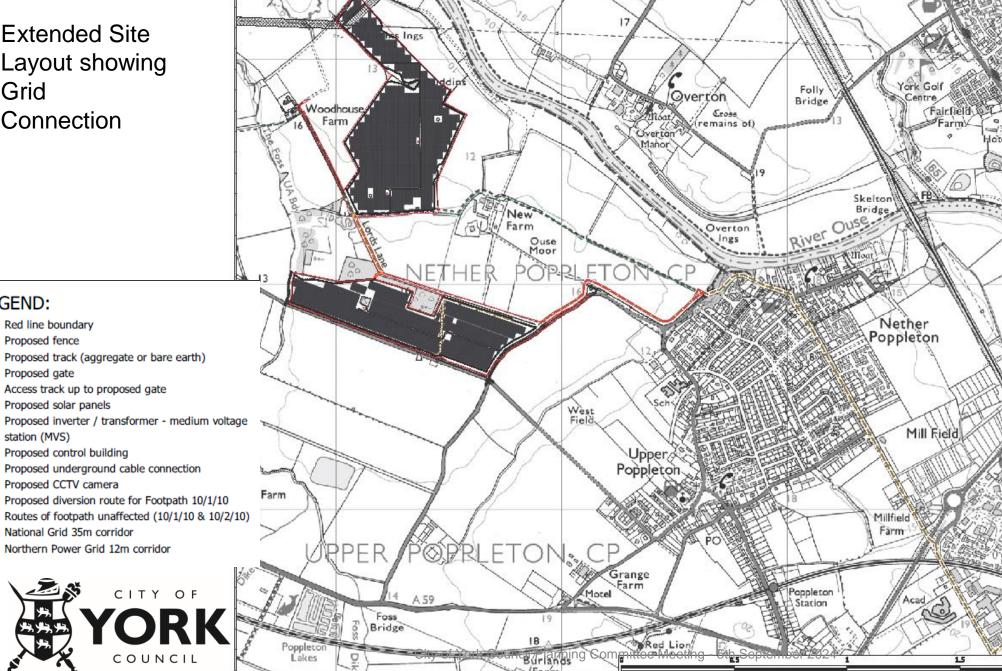
Northern Power Grid 12m corridor

CITY OF

Proposed track (aggregate or bare earth)

Proposed underground cable connection

Access track up to proposed gate



LEGEND:

Red line bounds

Proposed fence

Proposed track (agg Easl Proposed gate III Proposed solar panels

National Grid 35m corridor

Proposed diversion route for Footpath 10/1/10 Routes of footpath unaffected (10/1/10 & 10/2/10)

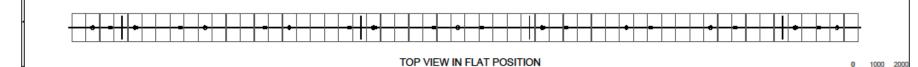
Ampyr Soler Burope

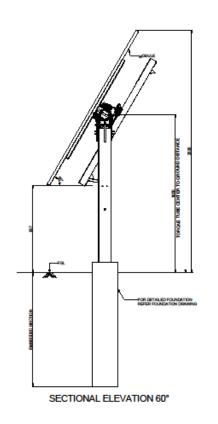
Proposed Poppleton Solar Farm -Submission Design (full site with Grid connection)

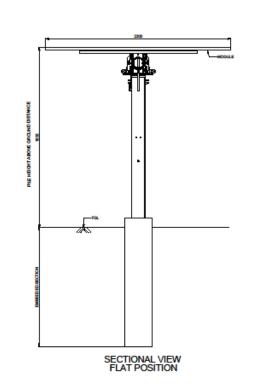
**MAMPYR** 

SGB36 / British National Grid \$215 HE SALES

Solar Panel **Cross Section** and Elevation







SCALE - 1:200 @A3

🔌 AMPYR

PHOTOAGLIANS PLANT AT POPPLERA

SCALE - 1:30 @A3

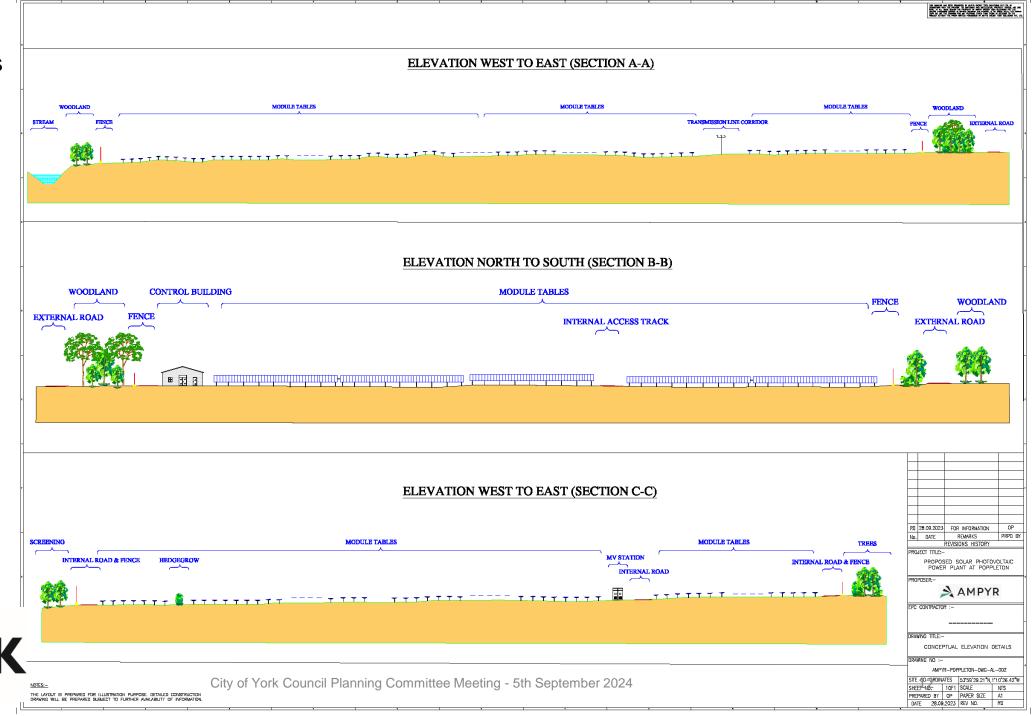
COUNCIL

CITY OF

THE DIMENSIONS/SIZE WILL BE FINALISED DURING DETINLIDIT/MESIAN-YORK Council Planning Committee Meeting - 5th September 2024 DEPTH OF THE POSTS WILL BE DECIDED AFTER THE GED-TECHNICAL INVESTIGATION. ALL DIMENSIONS ARE IN UM.

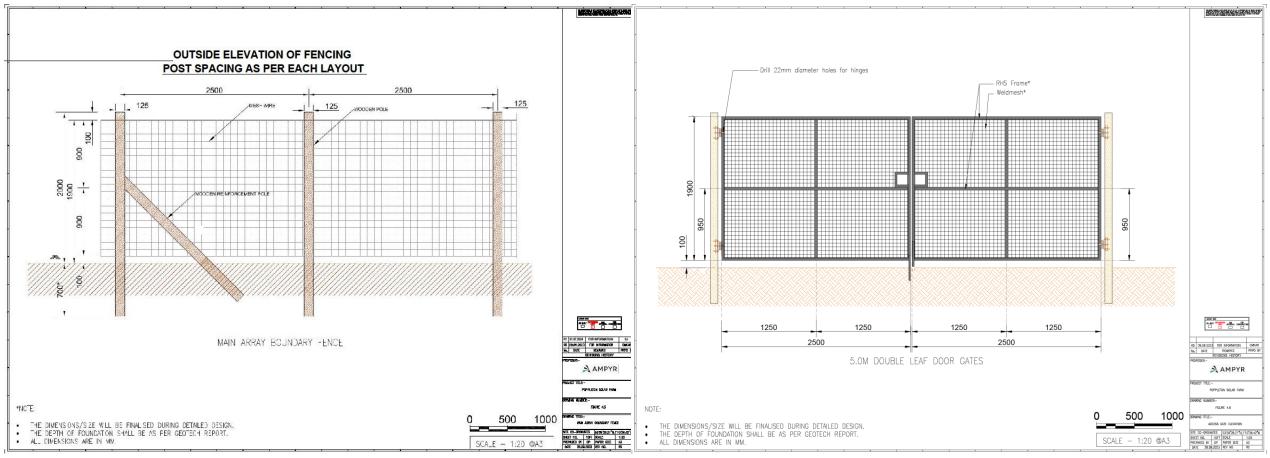
SHEETING: 10F1 SCALE ISO
PREPAREDBY EM PAPER SIZE AS
DATE 11.08.2023 REV NO. RO

#### **Conceptual Elevations**



#### Proposed Fence

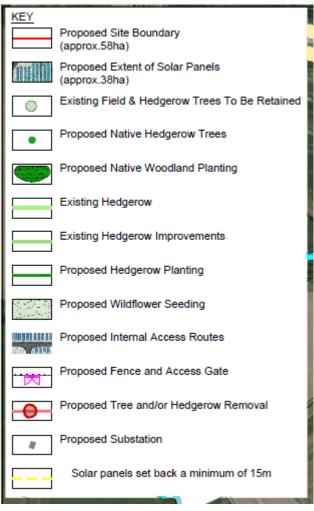
#### **Proposed Access Gates**

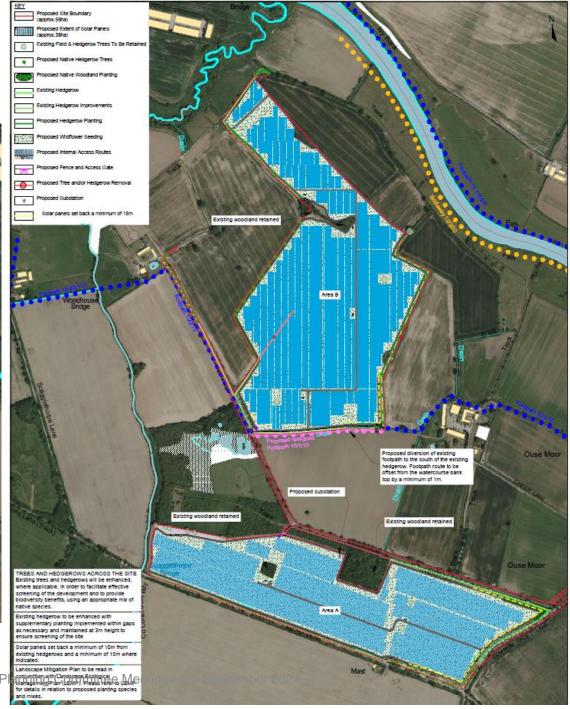




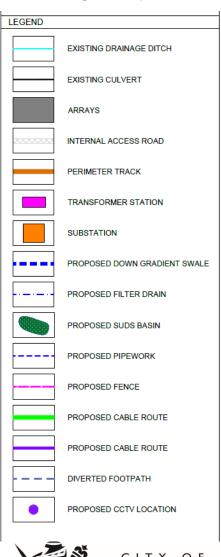
#### Proposed Landscape Mitigation Plan (Extracts)

COUNCIL



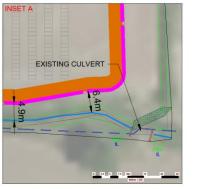



#### **Drainage Layout**

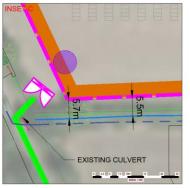


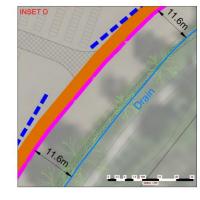





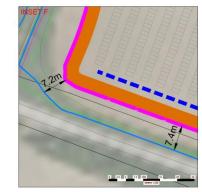












IND GOOT DECOURTION
COMMITTED CLAR EUROPE

PROPRIETOR SCHAP FARM

DISTANCE TO

Meeting 5th September 2024

15

5

### Public Rights of Way Diversion

#### LEGEND:

- Proposed diversion route for Footpath 10/1/10
- -- Route of footpaths unaffected (10/1/10 & 10/2/10)
- xxx Section of Footpath 10/1/10 proposed to be diverted
- Existing hedge
- Existing trees and their canopies
- Ditch or drain
- Pond
- Red line boundary
- Proposed fence
- Proposed track (aggregate or bare earth)
- Proposed gate
- Proposed solar panels
- Proposed inverter / transformer medium voltage station (MVS)
- Proposed CCTV camera



